## WELCOME TO THE CITY OF WALNUT CREEK OPEN SPACE

In 1974, a \$6.75 million bond was approved by the citizens of this community to purchase and preserve the undeveloped ridgelines that surround the city and contribute so much to its quality and character. With over 2,700 acres of oak woodlands, grassland savannah and chaparral, this is one of the largest city owned open spaces in the San Francisco Bay Area.

Located within **Shell Ridge** is the historic **Borges Ranch**, placed on the National Registry of Historic Places in 1981. Established in 1899, this still working cattle ranch features weathered barns and ranch buildings, corrals and the restored Borges family home. A picnic area and children's fishing pond are situated just below the ranch.

A popular Shell Ridge trailhead begins at **Howe Homestead**. This was the former home for James Howe, a foreign news correspondent and entrepreneur, and his wife Mia. The City's community garden is found here as well.

Lime Ridge encompasses both City of Walnut Creek and City of Concord properties. It contains some of the last remaining chaparral vegetation in the area. This preserve area is rich in diversity of both plants and animals and is protected more than other areas. Please heed the signage throughout.

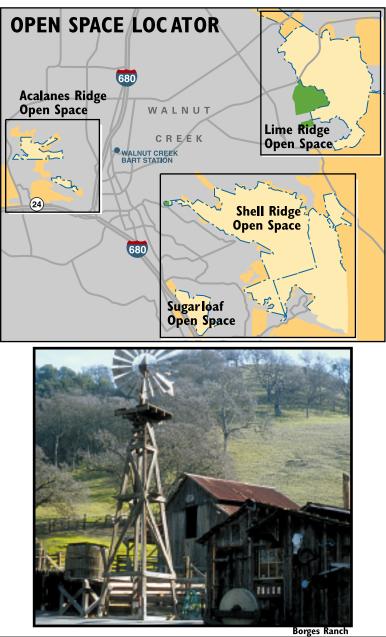
**Sugarloaf** presents an opportunity to stroll through one of the last walnut orchards in the City. **Acalanes Ridge** straddles the ridge between Lafayette and Walnut Creek providing vistas east toward Mt. Diablo and the other Open Space units.

Cattle graze throughout most of the Open Space areas, not only to preserve the area's cultural history but to reduce invasive weeds as well. They are generally very docile, and, although curious, will normally move away from people. Don't bother them and they won't bother you!

Hiking, horseback riding and mountain biking are all available in our Open Spaces. Please check the entry points and trail markers for regulations applying to specific areas or activities. Please remember, the efforts of *yesterday* created the opportunities of *today*. Do your part to preserve them for *tomorrow*.

Ι

٠

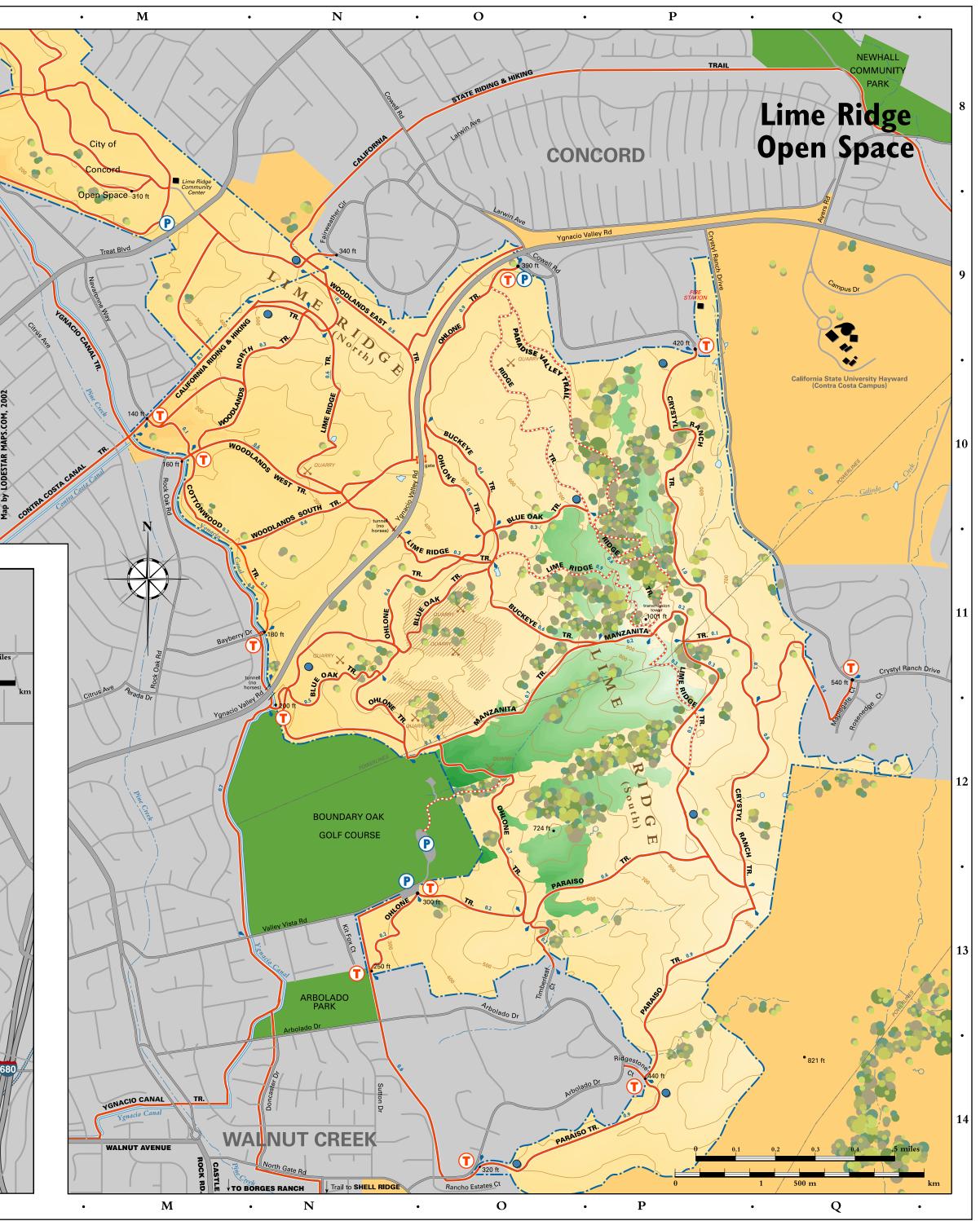


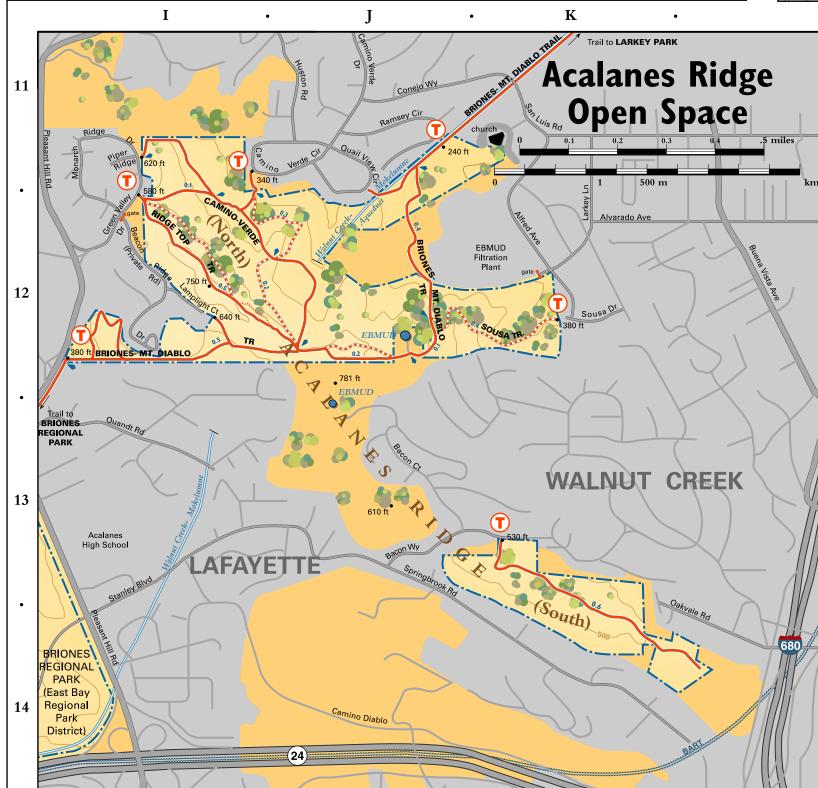
L

8

9

10





J

К

٠

L

•

## ODEN 2DVCE MYTANI CREEK

## WELCOME TO THE WALNUT CREEK OPEN SPACE

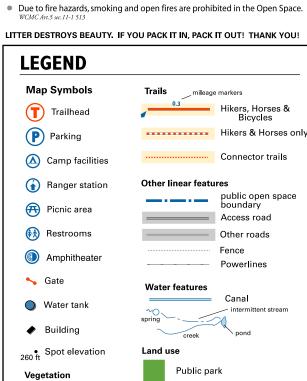
During your visit, please observe the following regulations;

- The Open Space is open to the public during daylight hours only. WCMCArt.4 sc. 11-1 401
- All plant, animal, and geological features are protected. Do not capture, collect or harm. *WCMC Arr.5 sc.* 11-1 506
- Bicycles are permitted only on paved trails and unpaved roads over eight feet in width, unless otherwise posted. Bicycles shall be operated in a safe manner with a speed not in excess of 15 M.P.H. WCMC Art.5 sc. 11-1 516
- Dogs must be securely leashed at all times, unless otherwise posted. WCMC Arr. 5 sec. 11-1 507
- Motorized vehicles of all types are prohibited. WCMC Art.5 sec. 11-1 515
- Firearms, weapons and destructive devices are not permitted. WCMC Art.5 sec. 11-1 505
- Camping and fires are not permitted. *WCMC Art 5 ve 11-1 502 503*
- Alcoholic beverages may not be consumed within the Open Space.
- Due to fire hazards, smoking and open fires are prohibited in the Open Space.

Urban area

Quarry

Privately held no public access



Oak woodland

Grassland

Chapparal

index contour (even one hundred feet)

